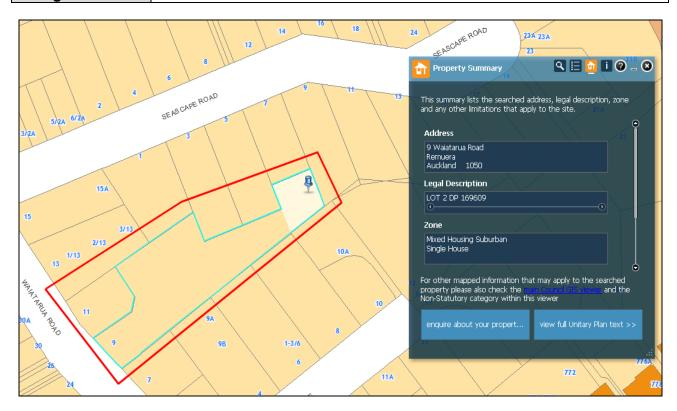
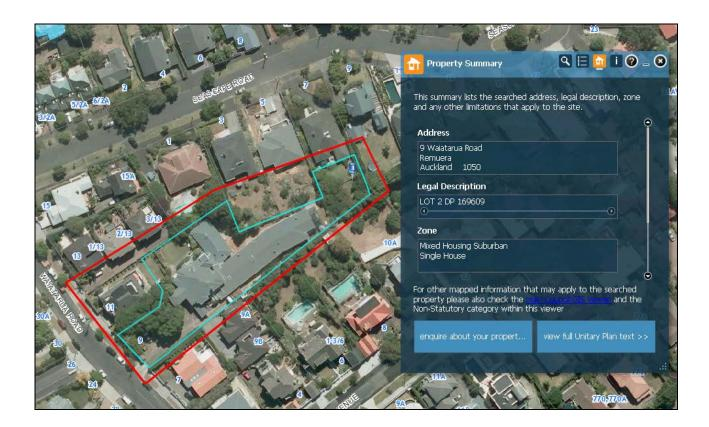


Subject Site	9 Waiatarua Road, Remuera
(if applicable)	
Legal Description	LOT 2 DP 169609
(if applicable)	
Description of	The entire property to be zoned Mixed Housing Suburban
change	







Subject Site	11 Matipo Street
(if applicable)	
Legal Description	Lot 6 DP9091
(if applicable)	
Description of	Rezone from Mixed Housing Suburban zone to Single House zone
change	, and the second



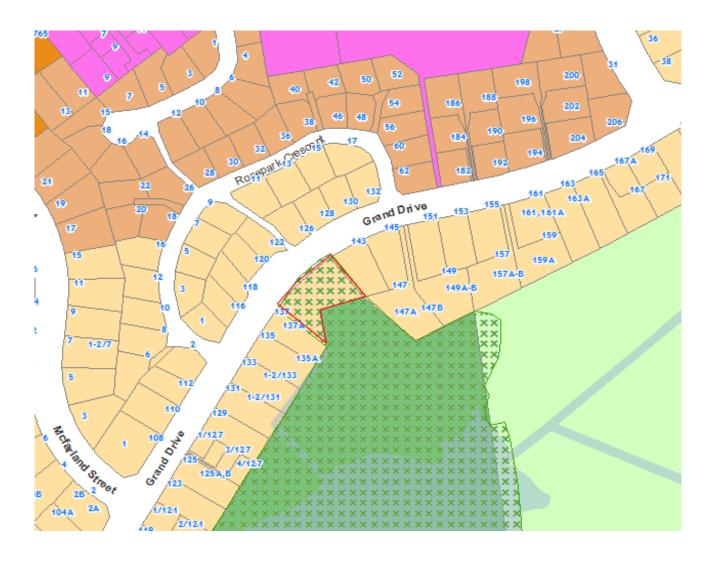


Subject Site	29,31,33 Fergusson Avenue
(if applicable)	
Legal Description	Lot 18 DP18996
(if applicable)	Lot 19 DP18996
	Lot 20 DP18996
Description of	Rezone from Single House zone to Mixed Housing Suburban zone
change	



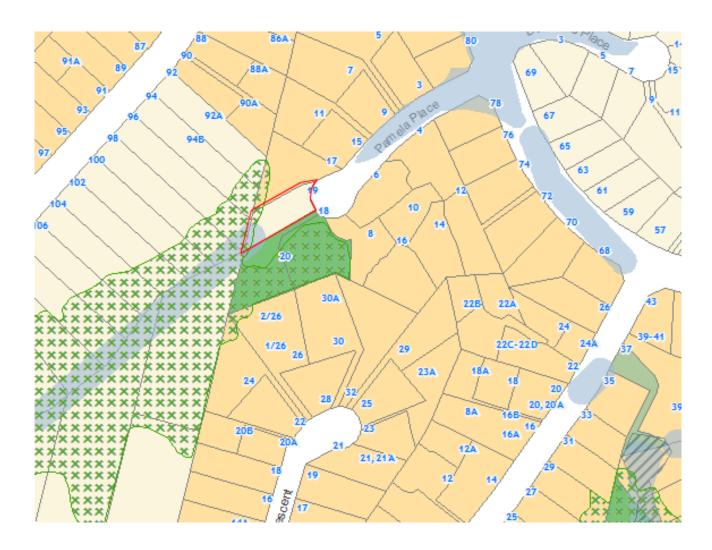


Subject Site	98 Abbotts Way Remuera
(if applicable)	
Legal Description	Lot 5 DP 89204
(if applicable)	
Description of	Rezone from Mixed Housing Suburban zone to Open Space - Conservation
change	zone



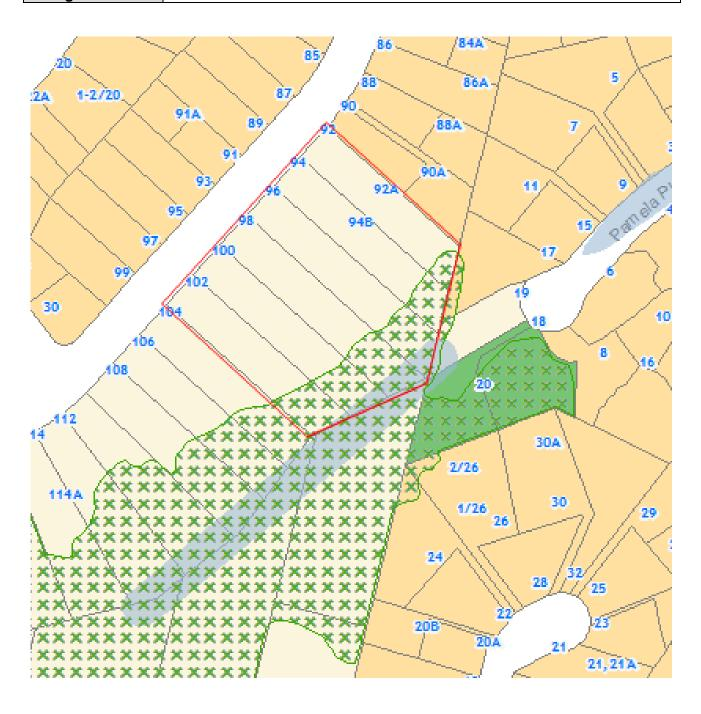


Subject Site	19 Pamela Place, Orakei
(if applicable)	
Legal Description	Lot 8 DP 61109 Allot 27
(if applicable)	
Description of	Rezone from Single House zone to Mixed Housing Suburban zone
change	





Subject Site	192 - 102 Allum Street, Orakei
(if applicable)	
Legal Description	
(if applicable)	
Description of	Rezone from Single House zone to Mixed Housing Suburban zone
change	· · · · · · · · · · · · · · · · · · ·





Subject Site	27R, 29R and 43R Powell Street, Avondale
(if applicable)	
Legal Description	
(if applicable)	
Description of	Rezone from Mixed Housing Suburban zone to Open Space - Conservation
change	zone





Rule or Section of Unitary Plan	MAPS – ZONE
Subject Site (if applicable)	1011 Mount Eden Road, Three Kings
Legal Description (if applicable)	PT ALLOTS 85A-85C SEC 10 AUCKLAND SUBS LOTS 278 286 DP 51921
Description of change	Rezone to POS – Sport and Active Recreation zone



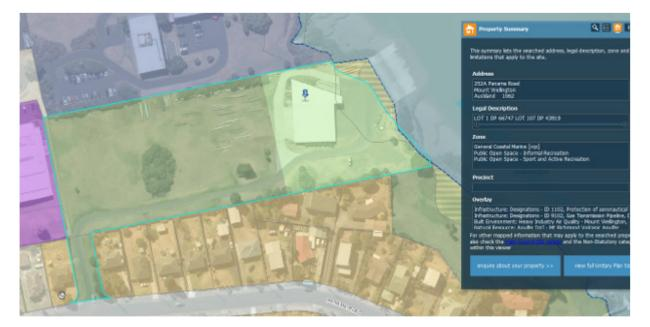
Map 101⁻ Graf King

There

Subrappr POS Reze Activ



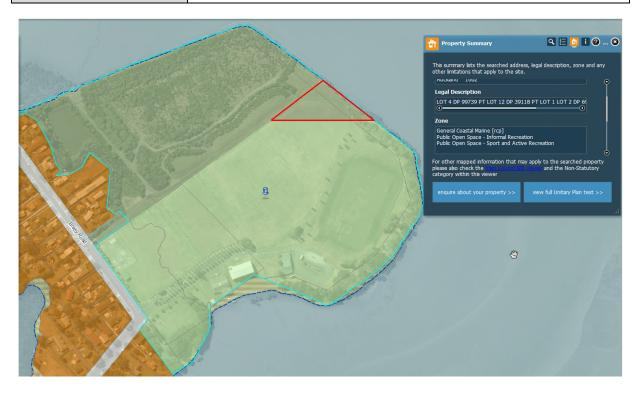
Rule or Section of Unitary Plan	MAPS – ZONE
Subject Site (if applicable)	252A Panama Road, Mount Wellington (Ian Shaw Park)
Legal Description (if applicable)	LOT 1 DP 66747 LOT 107 DP 43819
Description of change	Rezone to POS – Sport and Active Recreation zone





Attachment No 518:

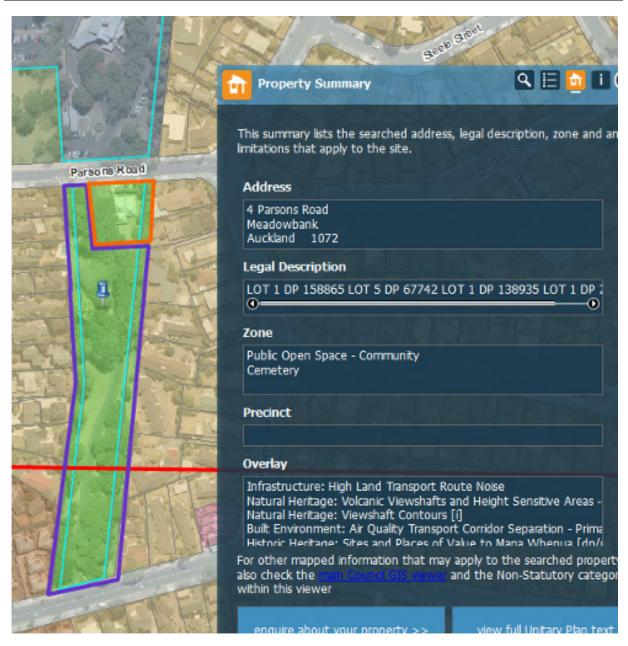
MAPS - ZONE
1-15 Brady Road, Otahuhu
LOT 4 DP 99739 PT LOT 12 DP 39118 PT LOT 1 LOT 2 DP 69382
ALLOTS 16-16A SMALL
Rezone the area outlined in red to POS – Sport and Active Recreation





Attachment No 519:

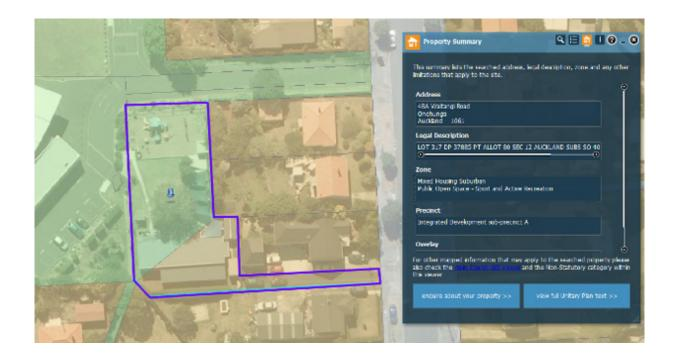
Rule or Section of Unitary Plan	MAPS – ZONE
Subject Site (if applicable)	4 Parsons Road, Meadowbank
Legal Description (if applicable)	LOT 1 DP 158865 LOT 5 DP 67742 LOT 1 DP 138935 LOT 1 DP 202220
Description of change	Rezone the areas outlined in orange and purple areas to Cemetery zone





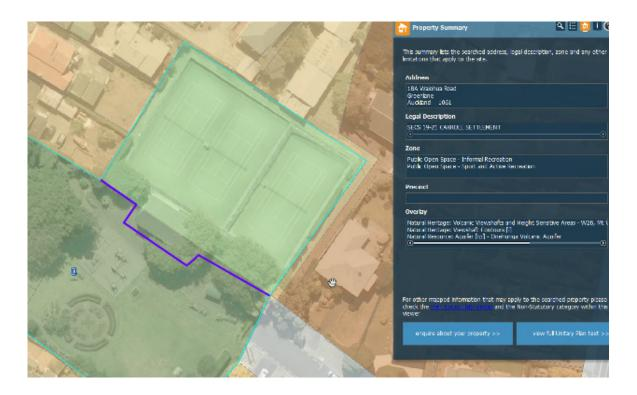
Attachment No 520:

Rule or Section of Unitary Plan	MAPS – ZONE
Subject Site (if applicable)	48A Waitangi Road, Onehunga
Legal Description (if applicable)	LOT 317 DP 37885 PT ALLOT 80 SEC 12 AUCKLAND SUBS SO 40175 GAZ 1950 P2074
Description of change	Rezone the part of the site currently zoned Mixed Housing Suburban zone to POS – Community zone





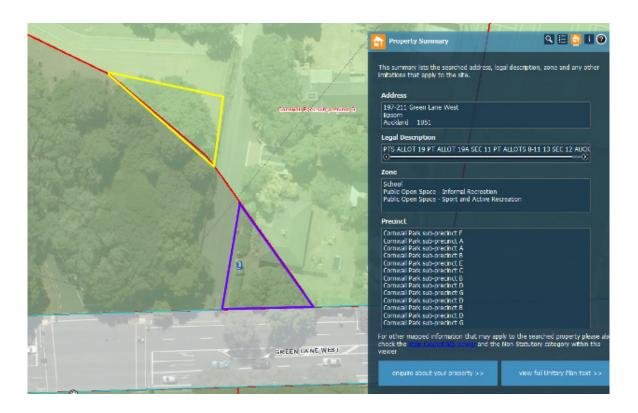
Rule or Section of Unitary Plan	MAPS – ZONE
Subject Site (if applicable)	18A Waiohua Road, Greenlane
Legal Description (if applicable)	SECS 19-21 CARROLL SETTLEMENT
Description of change	Realign the POS – sports and active recreation zone to follow the purpose line as shown below.

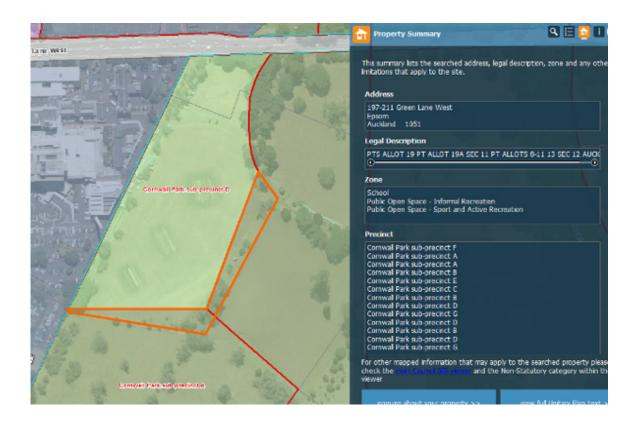




Attachment No 522:

Rule or Section of Unitary Plan	MAPS – ZONE
Subject Site (if applicable)	Cornwall Park
Legal Description (if applicable)	
Description of change	Realign POS - Informal Rec and POS – Sport & Active Recreation zone boundaries so doesn't cut through planted area – the area outlined in yellow.
	Realign POS -S&AR and POS - Informal Recreation zone boundary so that it doesn't go through middle of building – the area outlined in purple.
	Extend POS - S&AR zone boundaries so they don't cut through the playing fields – the area outlined in orange.
	Realign the sub-precinct boundaries accordingly.







Attachment No 523:

Rule or Section of Unitary Plan	MAPS – ZONE
Subject Site (if applicable)	560 Mount Albert Road, Three Kings
Legal Description (if	PT ALLOTS 85B-85C SEC 10 AUCKLAND SUBS GAZ 1988 p3976
applicable)	GN.B952064.1 SO 61151
Description of change	Rezone the area outlined in red to POS - Community.
	Realign the zone boundary so that it includes the associated carparking areas





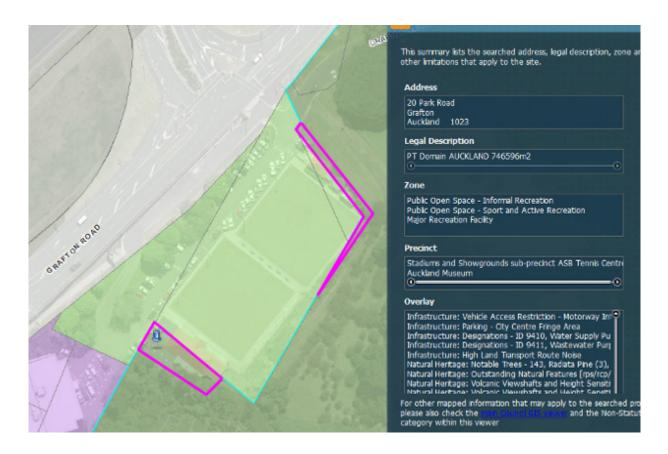
Rule or Section of Unitary Plan	MAPS – ZONE
Subject Site (if applicable)	13 May Road, Mount Roskill
Legal Description (if applicable)	PT LT 36 DP 42461 PT LT 6 DP 42283 LT 1 DP 153538 LT 1 DP 46871 LT 114 DP 37893
Description of change	Rezone the areas outlined in pink and red to POS - Community zone Rezone the areas outlined in yellow to POS - Informal Recreation zone





Attachment No 525.:

Rule or Section of Unitary Plan	MAPS – ZONE
Subject Site (if applicable)	20 Park Road, Grafton
Legal Description (if applicable)	PT Domain AUCKLAND
Description of change	Realign POS – Sport & Active Recreation zone and POS - Informal Recreation zone boundaries so they don't cut through buildings and structures by adding the areas outlined in pink to the POS – Sport & Active Recreation zone.
	Realign the eastern zone boundary along the edge of the bowling greens and rezone this residue balance of land from POS – Sport & Active Recreation zone to POS – Informal Recreation zone.



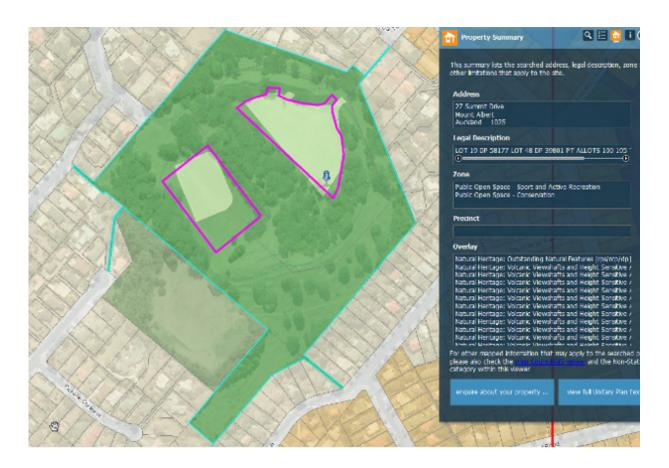


Rule or Section of Unitary Plan	MAPS – ZONE
Subject Site (if applicable)	69-71 Williamson Avenue, Grey Lynn
Legal Description (if applicable)	PT ALLOT 34 SEC 8 Suburbs AUCKLAND 102216m2, PT ALLOT 38 SEC 8 Suburbs AUCKLAND, PT ALLOT 39 SEC 8 Suburbs AUCKLAND, PT ALLOT 40 SEC 8 Suburbs AUCKLAND, PT ALLOT 41 SEC 8 Suburbs AUCKLAND, PT ALLOT 46 SEC 8 Suburbs AUCKLAND, PT ALLOT 47 SEC 8 Suburbs
Description of change	Rezone the pink area to POS – Sport & Active Recreation and remove the Pre-1944 Demolition Control overlay





Rule or Section of Unitary Plan	MAPS – ZONE
Subject Site (if applicable)	27 Summit Drive, Mount Albert
Legal Description (if applicable)	LOT 19 DP 58177 LOT 48 DP 39801 PT ALLOTS 100 195 TITIRANGI PARISH
Description of change	Rezone the areas outlined in pink to POS – Sport & Active Recreation zone



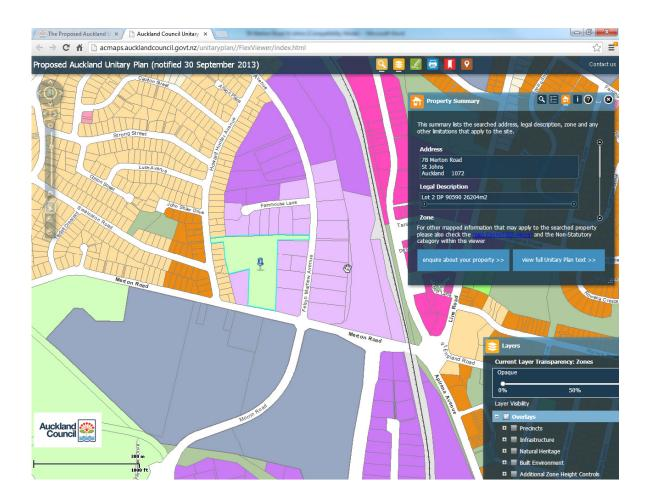


Rule or Section of Unitary Plan	MAPS – ZONE
Subject Site (if applicable)	2 Sturdee Street, Auckland Central
Legal Description (if applicable)	SEC 58 City AUCKLAND
Description of change	Rezone the area outlined in blue to POS - Informal Recreation zone.



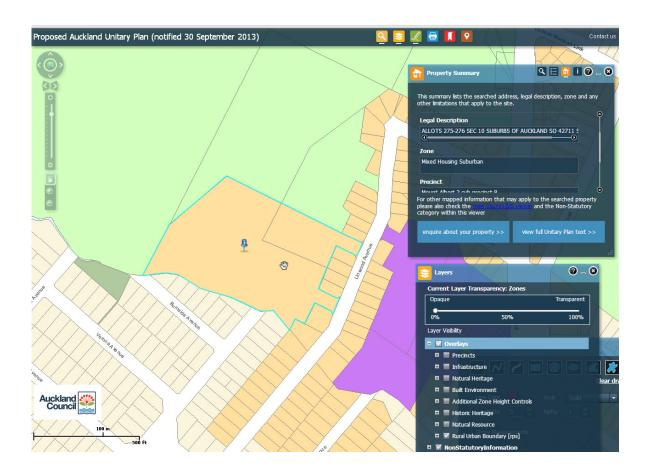


Rule or Section of Unitary Plan	MAPS – zoning
Subject Site (if applicable)	78 Merton Road, St Johns
Nature of change	Rezoning allows for compact housing and commercial uses. Due to the size of the site the development can be comprehensively planned to ensure good urban design
Changes required to be made	Rezone 78 Merton Road from Public Open Space to Mixed Housing Suburban with Mixed Use on the Merton Road frontage as shown in Attachment 530.



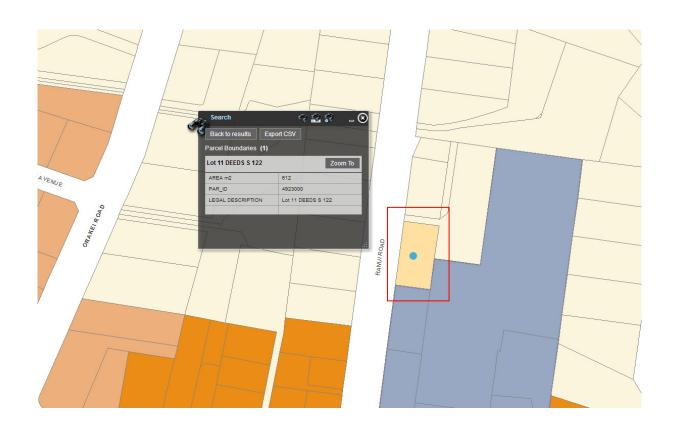


Rule or Section of	
Unitary Plan	Maps -
Subject Site (if	28A Linwood Ave, Mt Albert
applicable)	
Legal Description (if	
applicable)	
Nature of change	Incorrect zone
Changes required to be	Rezone to special purpose: tertiary education as shown in Attachment
made	531.



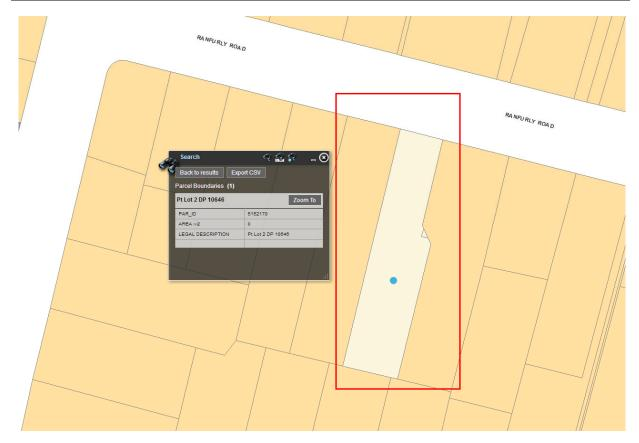


Rule or Section of Unitary Plan	MAPS – Zone
Subject Site (if applicable)	5 Ranui Road, Remuera
Legal Description (if applicable)	Lot 11 DEEDS S 122
Description of change	Rezone to Single House zone





Rule or Section of Unitary Plan	MAPS – Zone
Subject Site (if applicable)	88 Ranfurly Road
Legal Description (if applicable)	Pt Lot 2 DP 10646
Description of change	Rezone to Mixed Housing Suburban zone





Rule or Section of Unitary Plan	MAPS – Zone
Subject Site (if applicable)	21 Tawhiri Road, One Tree Hill
Legal Description (if applicable)	LOT 1 DP 89602
Description of change	Rezone to Single House zone





Rule or Section of Unitary Plan	MAPS – Zone
Subject Site (if applicable)	203 Marua Road, Mount Wellington
Legal Description (if applicable)	LOT 19 DP 19356
Description of change	Rezone entire parcel to Mixed Housing Suburban zone





Rule or Section of Unitary Plan	MAPS – Zone
Subject Site (if applicable)	1/8 Tranmere Road, Sandringham
Legal Description (if applicable)	LOT 45 DP 4767
Description of change	Rezone to Single House zone





Rule or Section of Unitary Plan	MAPS – Zone
Subject Site (if applicable)	6A Oregon Avenue, Avondale
Legal Description (if applicable)	Lot 2 DP 415312
Description of change	Rezone to Single House zone





Rule or Section of Unitary Plan	MAPS – Zone
Subject Site (if	3 Raetihi Crescent, Mount Albert
applicable)	5 Raetihi Crescent, Mount Albert
Legal Description (if	LOT 33 DP 17374 (3)
applicable)	LOT 32 DP 17374 (5)
Description of change	Rezone to Single House zone



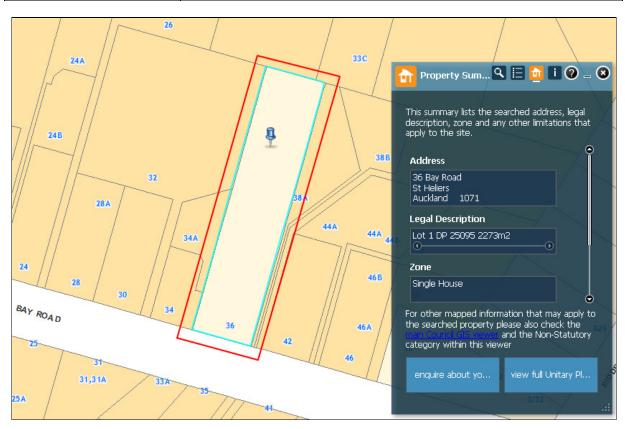


Rule or Section of Unitary Plan	MAPS – Zone
Subject Site (if applicable)	32 Apirana Avenue, Glen Innes
Legal Description (if applicable)	Lot 183 DP 44712
Description of change	Rezone to Mixed Housing Suburban zone



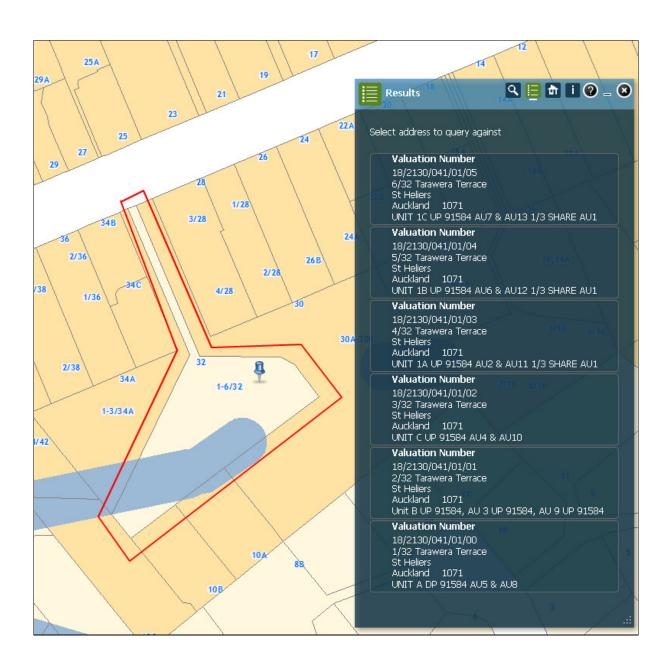


Rule or Section of Unitary Plan	MAPS – Zone
Subject Site (if applicable)	36 Bay Road, St Heliers
Legal Description (if applicable)	Lot 1 DP 25095
Description of change	Rezone to Mixed Housing Suburban zone



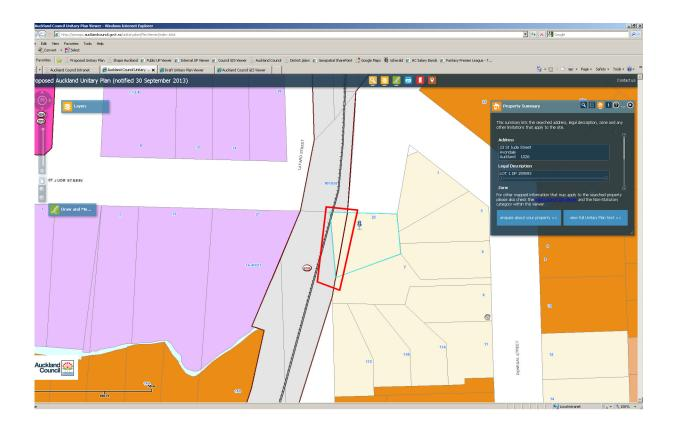


Rule or Section of Unitary Plan	MAPS – Zone
Subject Site (if applicable)	1-6/32 Tarawera Terrace
Legal Description (if applicable)	UNIT A DP 91584 AU5 & AU8 Unit B UP 91584, AU 3 UP 91584, AU 9 UP 91584 UNIT C UP 91584 AU4 & AU10 UNIT 1A UP 91584 AU2 & AU11 1/3 SHARE AU1 UNIT 1B UP 91584 AU6 & AU12 1/3 SHARE AU1 UNIT 1C UP 91584 AU7 & AU13 1/3 SHARE AU1
Description of change	Rezone to Mixed Housing Suburban zone



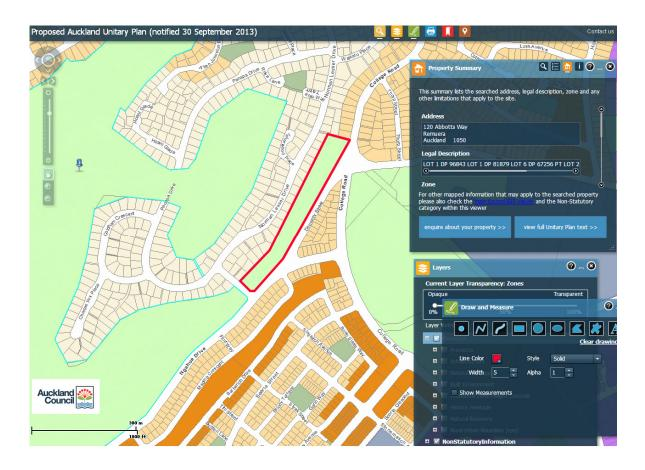


Rule or Section of Unitary Plan	MAPS - Designation
Subject Site (if	23 St Jude Street, Avondale
applicable)	Designation ID 6300, North Auckland Railway Line
Legal Description (if applicable)	LOT 1 DP 159593
Nature of change	The 'Road' zone of Morningside Drive should not cut through the Strategic Transport Corridor, rather the Strategic Transport Corridor should continue over the Road zone
Changes required to be made	Rezone part of parcel to Strategic Transport Corridor where it intersects with Designation 6300





Rule or Section of Unitary Plan	MAPS – zoning
Subject Site (if applicable)	120 Abbotts Way, St Johns
Nature of change	This is a progression between the two surrounding zonings and is suitable where a large site such as the Waiatarua Strip can be developed in a comprehensive well planned manner.
Changes required to be	Rezone Waiatarua Strip from Public Open Space to Mixed Housing
made	Urban as shown in Attachment 543.



Rezoning of 84 and 100 Morrin Road, Stonefields Lot 805 DP 442159 and Lot 803 DP 442159

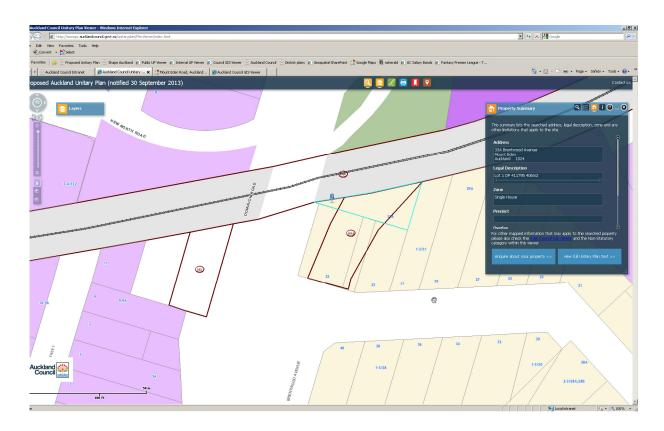
Amend Public Open Space zone to reflect area shown in Figure 1.

Figure 1. Proposed Area for Public Open Space Zone – Informal Recreation



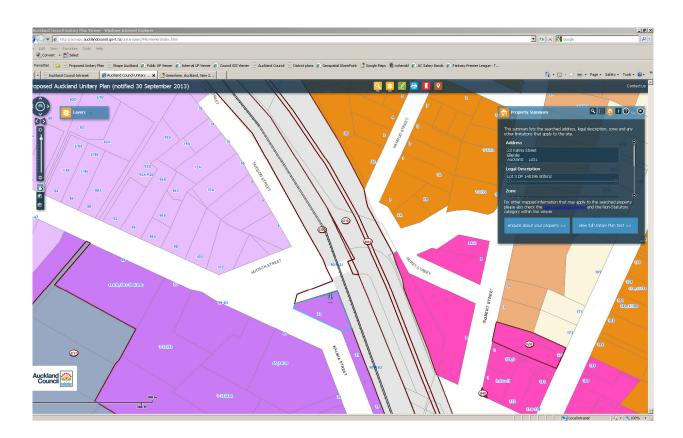


Rule or Section of Unitary Plan	MAPS - Designation
Subject Site (if applicable)	Dominion Road, Mount Eden (Adjacent to 33A Brentwood Avenue) Designation ID 6300, North Auckland Railway Line
Nature of change	The 'Road' zone of Dominion Road should not cut through the Strategic Transport Corridor, rather the Strategic Transport Corridor should continue over the Road zone
Changes required to be made	Rezone road within Designation 6300 to Strategic transport corridor where it intersects with Dominion Road.



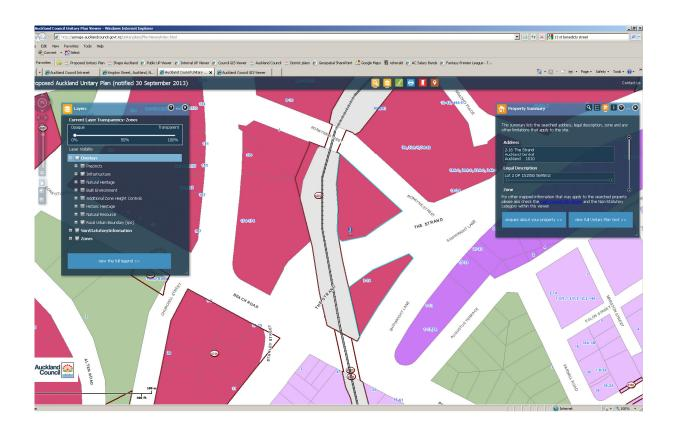


Rule or Section of Unitary Plan	MAPS - Designation
Subject Site (if applicable)	Hudson Street (adjacent to 23 Kalmia Street) Designation ID 6300 (North Auckland Railway Line)
	Designation ID 6718 (State Highway 1)
Nature of change	The Strategic Transport Corridor zone should not be cut by the Road zone of Hudson Street.
Changes required to be made	Rezone to Strategic Transport Corridor where Road zone covers designations at Hudson Street





Rule or Section of Unitary Plan	MAPS - Designation
Subject Site (if applicable)	(Adjacent to) 2-16 The Strand Auckland Central
	Designation ID 6300 (New Zealand Railways Corporation (KiwiRail))
Nature of change	
	 The 'Road' zone of The Strand should cut through the Strategic Transport Corridorbetween Beach Road and Ronayne Street
Changes required to be	
made	Rezone Strategic Transport Corridor to Road zone where it crosses The Strand





Rule or Section of Unitary Plan	MAPS - Designation
Subject Site (if applicable)	Market Road overbridge (adjacent to 55 Market Road Remuera)
	Designation ID's: 6300 (North Auckland Railway Line), 6720 (State Highway 1)
Nature of change	
	 The Strategic Transport Corridor zone should not be cut by the Road zone of Market Road.
Changes required to be made	Rezone to Strategic Transport Corridor where Road zone crosses designations at Market Road

